The Flow Conditions in the Epikarst Zone of a Karst Aquifer. Case Study: Suva planina Mt., East Serbia

Branislav Petrović



Дигитални репозиторијум Рударско-геолошког факултета Универзитета у Београду

[ДР РГФ]

The Flow Conditions in the Epikarst Zone of a Karst Aquifer. Case Study: Suva planina Mt., East Serbia | Branislav Petrović | International Scientific Conference "Man and Karst 2022" | 2023 | |

http://dr.rgf.bg.ac.rs/s/repo/item/0008393

Дигитални репозиторијум Рударско-геолошког факултета Универзитета у Београду омогућава приступ издањима Факултета и радовима запослених доступним у слободном приступу. - Претрага репозиторијума доступна је на www.dr.rgf.bg.ac.rs The Digital repository of The University of Belgrade Faculty of Mining and Geology archives faculty publications available in open access, as well as the employees' publications. - The Repository is available at: www.dr.rgf.bg.ac.rs



Dimesco

Chair

C.I.R.S. Ragusa



in Sicily



UNESCO Chair on Karst Education University of Nova Gorica in cooperation with ZRC SAZU Karst Research Institute



Parrocchia Santuario Maria SS. di Custonaci





Città di Custonaci

ManandKarst2022

INTERNATIONAL SCIENTIFIC CONFERENCE September 12th- 17th Custonaci, Italy

Proceedings Edited by Rosario Ruggieri

Speleologia Iblea 17 • Anno 2023 - ISBN 978-88-947661-1-0

SPELEOLOGIA IBLEA

Volume 17 - 2023



Speleology and Environment Series

Published by

CIRS - Centro Ibleo di Ricerche Speleo-Idrogeologiche

Scientifical and cultural association founded in 1974

Via Torrenuova, 87 - 97100 Ragusa - Italy

Tel. +39 351 9863290 - E.mail: info@cirs-ragusa.org

www.cirs-ragusa.org

Autorizzation of the Court of Ragusa n. 4 dated 12-20-1995 ISBN 978-88-947661-1-0

Front cover:

Painting depicting the mountainous area of Custonaci with Monte Cofano in evidence, created by Samvel M. Shahinyan during his participation in Man and Karst 2022.

Back cover:

Glimpse of the coastal plain of Custonaci with the Grotta Mangiapane on the right side and Mount Cofano in the background.

Photo by: *R. Ruggieri*

All right reserved This book of any parts thereof not be reproduced in any from without written permission.

Printed by: *Barone e Bella Ragusa, October 2023*




C.I.R.S.

Centro Ibleo di Ricerche Speleo-Idrogeologiche







UNESCO Chair on Karst Education University of Nova Gorica in cooperation with ZRC SAZU Karst Research Institute

Proceedings of



INTERNATIONAL SCIENTIFIC CONFERENCE September 12th- 17th Custonaci, Italy

edited by Rosario Ruggieri

International Scientific Conference Man and Karst 2022 September 12 th / 17 th 2022 Custonaci, Italy	Speleologia Iblea	Vol. XVII	pp. 131 - 137	Ragusa 2023	
----------------------------------------------------------------------------------------------------------------------------------	----------------------	-----------	---------------	----------------	--

THE FLOW CONDITIONS IN THE EPIKARST ZONE OF A KARST AQUIFER. CASE STUDY: SUVA PLANINA MT., EAST SERBIA

Branislav Petrović

The Centre for Karst Hydrogeology, Department of Hydrogeology, Faculty of Mining and Geology, Belgrade University, e-mail: branislav.petrovic@rgf.bg.ac.rs

Abstract:

The epikarst as a part of the karst aquifer represents a complex point of contact and mixing of unconsolidated material from the terrain surface, carbonate rocks altered by "corrosive" water, flora and fauna (and remains of), which is partially saturated with groundwater. Significant amounts of (plant accessible) water, and other solutes and particles, can be stored in this zone for extended periods of time. Thus, attenuation or biochemical processes could start in this layer and change quality of infiltrated water. However, due to flow concentration in the epikarst, water and contaminants, as well as different types of organic and inorganic particles and colloids, can also be detached and transported downward to the active conduit network of aquifer. The nearly horizontal cave named Peč is developed in Upper Jurassic (Tithonian) limestone of Suva Planina Mt. The study of the epikarst in this area consisted of two elements: a short-term (transient) tracer experiment (artificial tracer) and a short-term experiment with "light" contaminant – manure ("natural" tracers). Tracer experiment had a twofold goal: characterizing the flow conditions in the epikarst and studying solute transport. The virtual velocity of the circulating water through the layer of epikarst and karstified limestone, was calculated: 0.0041 m/s to 0.006 m/s. Breakthrough curves of the dye tracer showed existence of three types of fissures/fractures differing in their hydrogeological function resulting mainly from the aperture width, and it is based on the different types of water flow occurring in the unsaturated (epikarst) zone: 1) large fracture – drains; 2) medium fracture; 3) small fissures.

Keywords: epikarst, tracer test, shallow cave, Suva Planina Mt., Serbia.

Introduction

The term epikarst, since its appearance until today, has attracted a lot of attention, and sometimes very opposing views of researchers. Numerous studies in which the authors consider the existence, influence and functions of the epikarst encounter conflicting opinions and the fact is that the scientific community has not yet fully agreed on the function of this "phenomenon" and the zone in the karst that this term defines (Petrović, 2020b). Epikarst represents the highest part of the limestone rock mass that is exposed to karstification, i.e. a layer of partially altered rock that has not yet become soil, and in which water permeability (due to fissures) and diffuse water circulation is significantly higher and more evenly distributed in space (vertically and horizontally) compared to the rest of the karstified rock mass (Klimchouk, 2000). The epikarst as a part of the karst relief (and aquifer) represents a complex point of contact and mixing of unconsolidated material from the terrain surface, carbonate rocks altered by "corrosive" water, flora and fauna (and remains of), which is partially saturated with groundwater. Recharge of karst aquifers, usually, occurs via the unsaturated zone which uppermost part could be epikarst zone. However, in most of the cases the functioning of this zone has not yet been

clarified. Significant amounts of (plant accessible) water, and other solutes and particles, can be stored in this zone for extended periods of time. Thus, attenuation or biochemical processes could start in this layer and change quality of infiltrated water. However, due to flow concentration in the epikarst, water and contaminants, as well as different types of organic and inorganic particles and colloids, can also be detached and transported downward to the active conduit network of aquifer. Therefore, a tracer experiment, along with monitoring of rainfall (snowmelt) events, was used to examine circulation of solutes between the land surface and water outlets (drops and trickles) into a shallow Peč cave in the eastern part of Suva Planina Mt., in the South-eastern Serbia (Fig. 1). Mesozoic karst outcrops of Eastern Serbia cover an area of approximately 3,350 km² (Stevanović 1994), while Suva Planina Mt. karst area covers about 7.5% of that surface (Stevanović 1995). Suva Planina Mt. is located approximately 230 km SE from Belgrade. Studied epikarst and karst aquifer system are formed on the north-eastern slopes of the mountain that is actually part of the Carpatho-Balkanides orogenic belt and mountain chain. The research area has a moderate-continental climate with characteristically long and cold winters and relatively warm summers. Part of the area at altitudes above 800 m has the characteristics of a mountain climate.

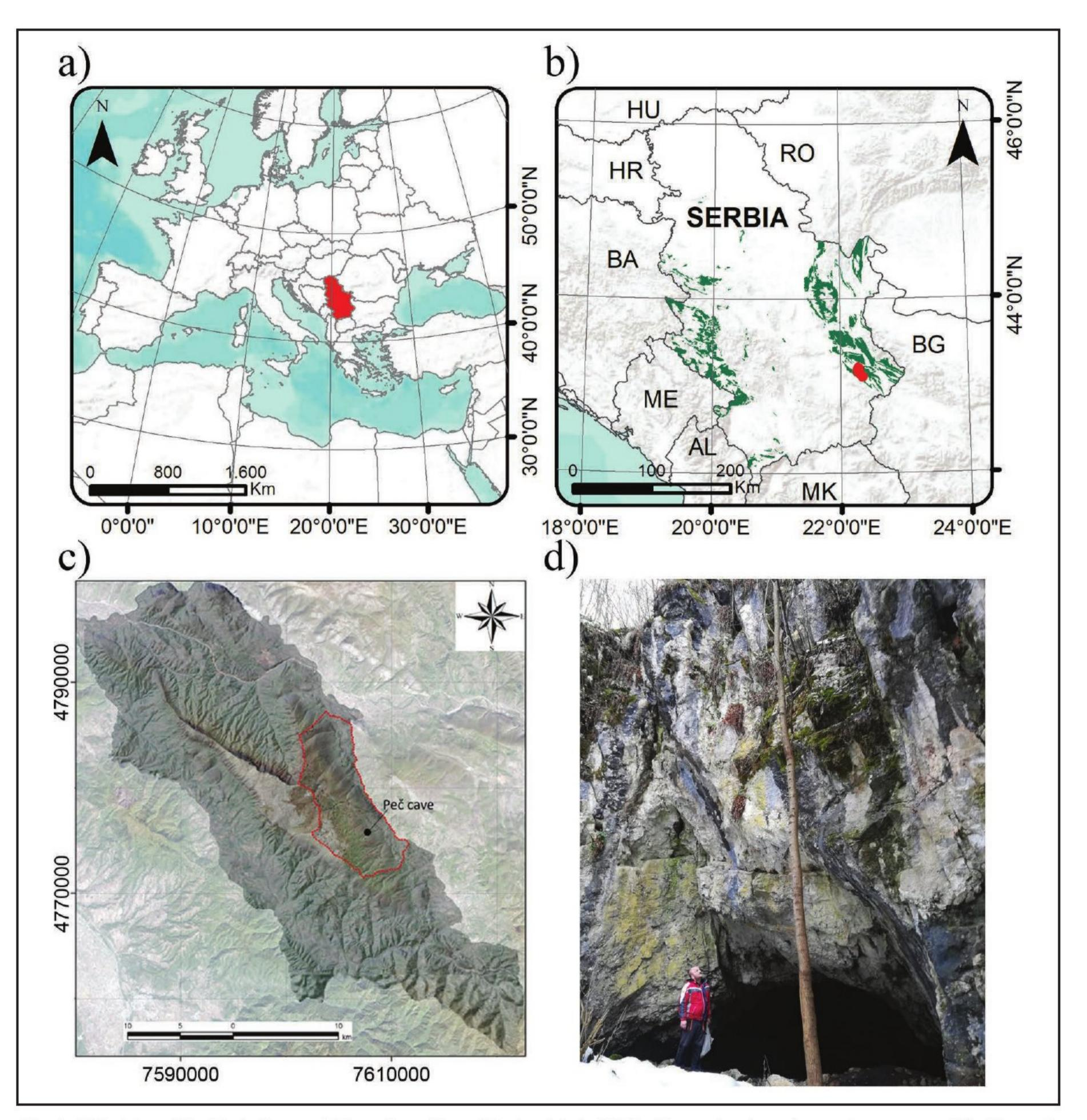


Fig. 1 a) Position of Serbia in Europe b) Location of Suva Planina Mt. in SE Serbia – red coloured area, karst areas of Serbia are in green colour, c) Suva Planina Mt. with position of Peč cave, d) entrance to Peč cave

Suva Planina Mt. is asymmetrical, normal anticline and its geological setting is very complex due to multiple thrusting and faulting that occurred during the Caledonian Orogeny, the Hercynian orogeny and finally the Alpine orogeny (Dimitrijević et al, 1980). It is actually in the form of SE plunging anticline. The process of erosion in the ascended NW part of the anticline caused destruction of limbs of anticline, that are created of Mesozoic limestone and dolomite, to the core of anticline which is mainly made up of Devonian and Permian clastic rocks (Petrović & Marinović 2022; Marinović & Petrović, 2021; Petrović 2020a; 2020b). The regional NW-SE dislocations shaped relief while local faults that are transversal caused the enhancement of the karstification process in the limestone and dolomite. Several karst aquifers have been created in faulted, fissured and karstified carbonate rocks of the Middle and Upper Jurassic and Lower Creta-

ceous age. The karstification of a landscape resulted in a variety of mid- or small-scale features both on the surface and beneath. On exposed surfaces all over the mountain, small features are developed and include solution flutes, runnels, some limestone pavement (clints and grikes), kamenitzas. Medium-sized features includes sinkholes/ dolines while there are several caves and jamas, particularly on the western and northern slopes of the mountain, that are steeper than the one on the east and south side (Petrović 2020b). It needs to be said that mountain is covered, but unevenly, with forest vegetation (east and south part) and pastures and meadows (middle and west part). Surprisingly, one of fewer known caves is developed on the east slope. The nearly horizontal cave named Peč is developed in Upper Jurassic (Tithonian) limestone (Fig. 1c and 1d), beneath soil-mantled convex hillslope with thickets of beech and hornbeam. About 0.1 to 0.3 m of

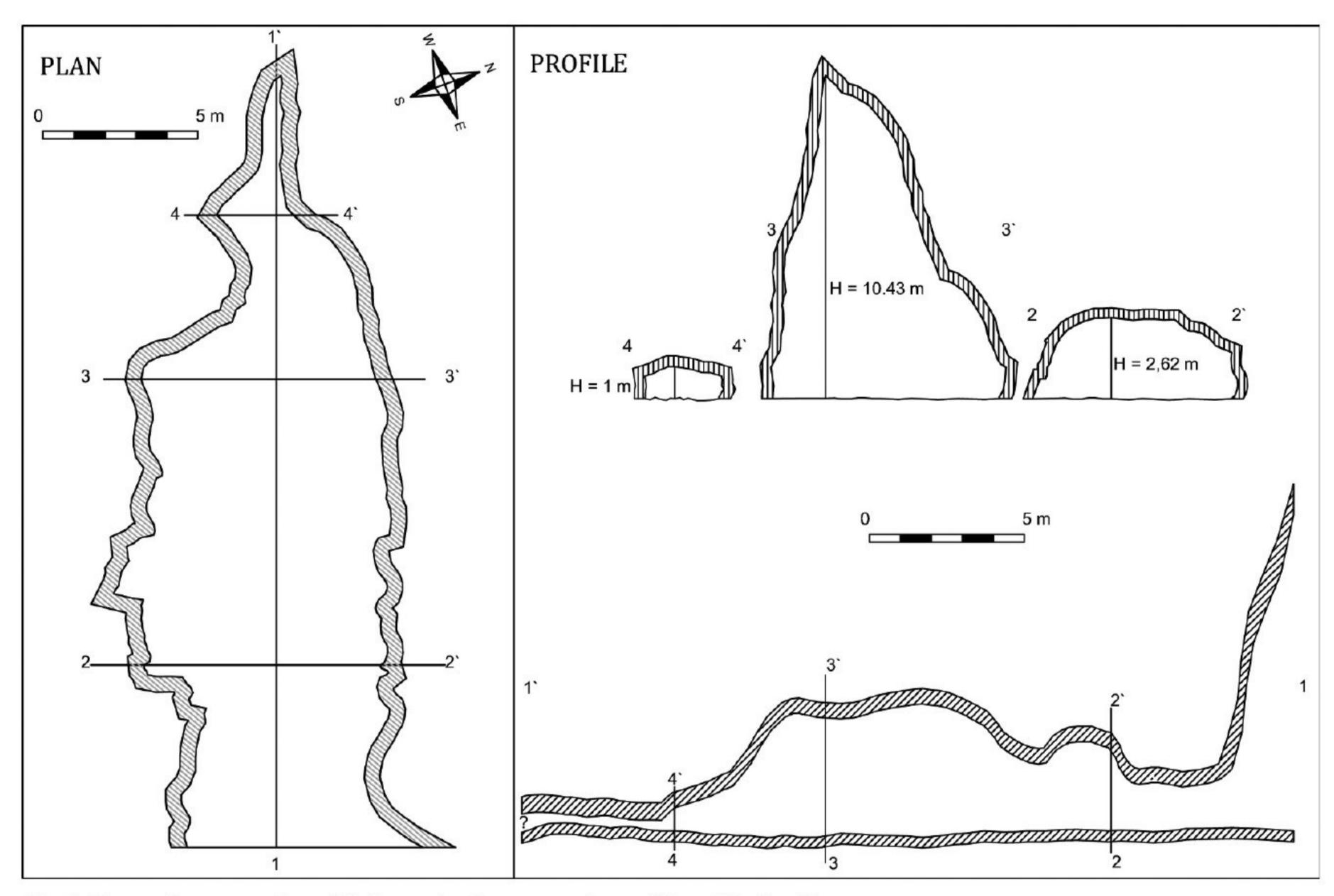


Fig. 2 Plan and cross-section of Peč cave, in the eastern slope of Suva Planina Mt.

soil and 3.5-12 m of karstified limestone (plus epikarst) overlie the 20.5 m long cave, with smaller and inaccessible 4.5 m long sub-horizontal channel in the end (Fig. 2).

Methods

The study of the epikarst (Peč cave) consisted of two main elements: a short-term (transient) tracer experiment (artificial tracer) (Fig. 3a) and a short-term experiment with "light" contaminant – manure ("natural" tracers). This paper will be focused on the artificial tracer (Uranine) experiment and its results. Several outlets from fractures at the cave roof, where water in form of drops and trickles appears were monitored and sampled (Fig. 3a and 3b). To study the response of the unsaturated zone to natural rainfall (snowmelt) events, discharge, temperature and electrical conductivity (EC) were monitored as well. Discharge was measured by collecting water from fractures in plastic pots and its summation in the selected periods of time. Temperature and EC were monitored using a conductivity probe (WTW -Cond 340i/set). Containers for water sampling were placed at the locations where traces of dripping water were observed, inside the Peč cave on 16th February 2019. Locations for collecting of percolated water were marked with letters of the alphabet from A to M (Fig. 3a and 3b). The location closest to the entrance is location A and the location where traces of dripping water were visible and which was the farthest from the entrance of the Peč cave, is location L. Sampling of percolated water have been started few hours before pouring of tracer (Fig 3c) on the selected location - LPT on Fig. 3a, and continued with containers on 10 locations, in appropriate time periods for next 6 days (Fig 3d). Tracer experiment had a twofold goal: characterizing the flow conditions in the epikarst and studying solute transport. A quantity of 10 litre solution of 50 g of Uranine - Sodium flourescein was poured on the surface above cave - LPT, with pouring of additional 80 l of water (Petrović, 2020b). Samples were compared to previously prepared standards by using of field UV illumination set, intending to confirm presence of tracer. Afterward, all collected samples were transported and analysed in the laboratory with fluorometer: 10AU Field and Laboratory Fluorometer by Turner Design, and precise concentration of tracer were obtained.

During the monitoring, a constant decrease in the amount of percolated water was observed, so that at locations A, B, G and M, only occasional sampling of water was possible for Na-fluorescein concentration analyse, and at locations E, J and K, it was not possible to measure the specific electrical conductivity and water temperature in several time intervals. On the last day of the experiment, 23rd February 2019, the amount of water dropped drastically in all locations. Thus, the experiment had to be finished.

Results

Collecting of dripping water started a day before the tracing test itself. The tracer only needed 1 hour (probably less) to reach almost all parts of the cave (Fig. 4 and 5), because the tracer was poured at 1:00 PM on 18th February, and the first samples taken at 2:00 PM, already had significant concentration of Uranine. The tracer was de-




Fig. 3 a) The LTP with locations of containers for collecting of dripping water; b) Containers on locations within cave; c) Pouring of Uranine; d) Collecting of samples

tected in samples from locations: A, C, D, F, H, I and L, in certain concentrations, while at locations B, G and M it was not detected in any sample.

It is possible to separate three groups of locations according to the position in the cave and according to the amount of water that was dripping: the first group H, I and L; second group C, D and F; third group A, B, G and M.

At the locations of the 1st group: H, I, L, the tracer appeared in the first sample taken after pouring of tracer (Fig. 4 and 5), and the highest concentration was at location H (0.13 μ g/l). The highest concentration of tracer - 0.17 μ g/l, in general, during monitoring was recorded at location H at 4:00 PM on February 18, 2019, after which lower concentrations were recorded at that location until 9:00 AM on February 19, 2019 and since that moment Na-fluorescein has not been detected (Fig. 4 and 5). It is observed that the tracer at location I appears in three waves (no tracer was detected in certain samples - Fig. 4 and 5), while the peak in the second wave (0.09 μ g/l) is higher than in the first wave at that location (0.08 μ g/l l), and in the third wave the peak (0.14 μ g/l) is even higher than in the second wave.

The last sample with dye tracer, in other locations where the tracer appeared at some point, was detected 21 hours after the tracer was poured.

The breakthrough curve at location H indicates that the groundwater to this location circulated through a dispersed system of cracks and caverns (Milanović P, 1979), the intensity curve from location I has similar characteristics, only the concentrations from wave to wave of dye tracer

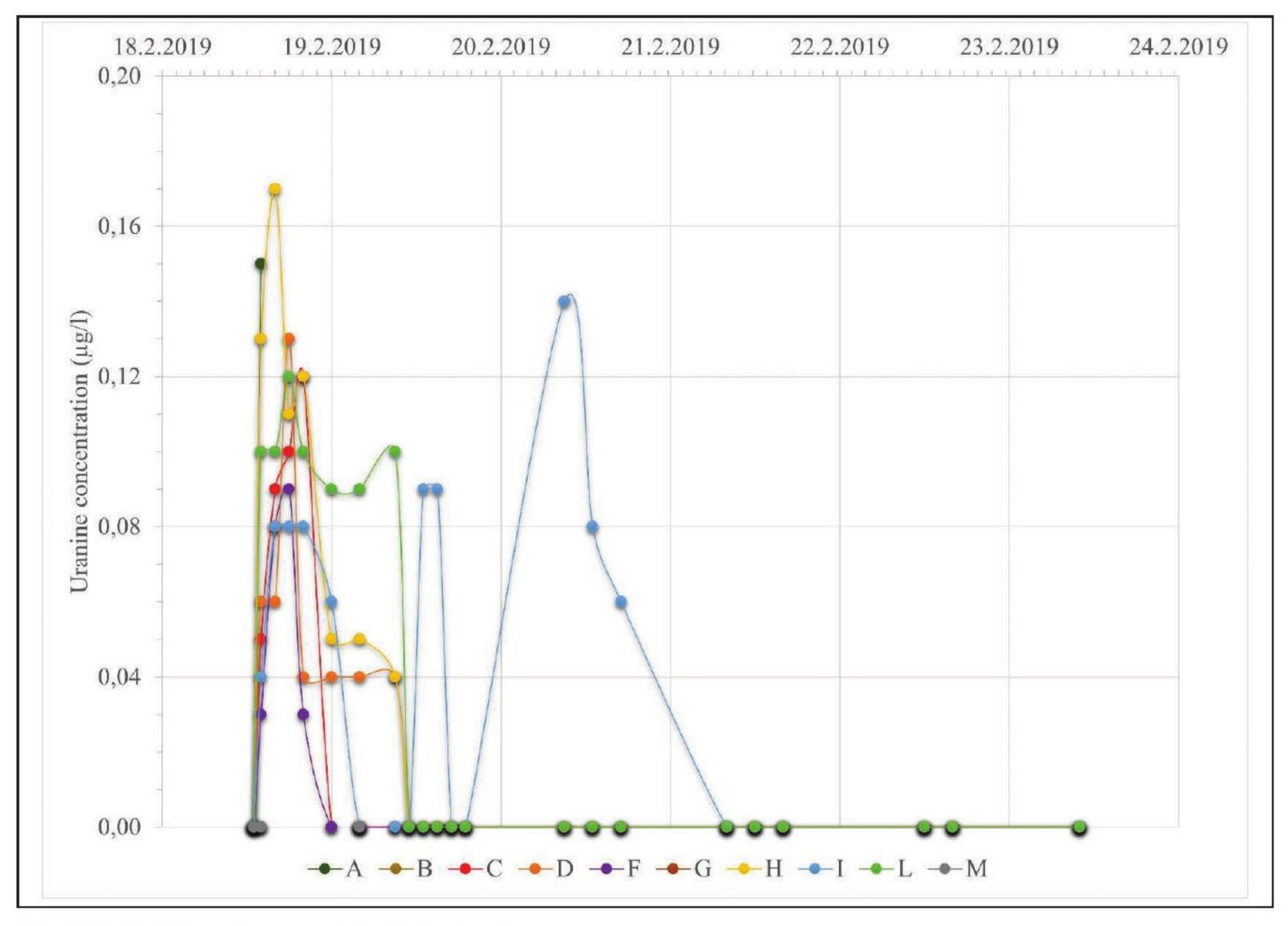


Fig. 4 The breakthrough curves at monitoring locations

appearance are higher, so it can be assumed that it is a consequence of flow through cavities with a higher gradient. The tracer intensity curve at location L shows a more extended wave, without a sufficiently pronounced maximum (although there is one peak), which indicates a slower flow of water towards that location, or the caverns are of smaller dimensions than those leading to location H.

The tracer was detected at the locations of groups: C, D and F (closer to the cave entrance) at the same time in the first sample after pouring the dissolved tracer, and the highest concentration was at location D (Fig. 4 and 5). At locations C and F, Na-fluorescein was no longer detected in any sample after 2/18/2019 at 8 PM, while at location D it was present in the samples until February 19, 2019 at 9 AM (Fig. 4 and 5).

The breakthrough curve of the tracer at location C indicates a wave where the concentration in each subsequent sample increases and after a pronounced maximum drops sharply (Milanović P, 1979), the breakthrough curve for location D has similar characteristics, only the drop in the concentration of the tracer is not sudden, so it can be assumed that this is a consequence of the flow through cavities of a smaller diameter than those through which the groundwater reached location C, considering that the distance from location C to location D is only 0.9 meters. The tracer intensity curve at location F has exactly the same characteristics as at location C, only the concentrations are lower, which means that the groundwater towards that location also passed through smaller caverns. the number of samples was the smallest (Fig. 4 and 5), the tracer was detected only at location A, in the first sample, which was taken after pouring the tracer, in a concentration of 0.15 μ g/l.

The fact is that the tracer travelled a straight-line distance of 17 meters in no more than 1 hour, to the point of percolation, on the ceiling above location H (where the highest concentration was recorded), and that it was also detected at location A (straight-line distance of 22 meters) and at location L (15 meters) in the same series of samples. The virtual velocity, calculated based on those data, of the circulating water through the layer of epikarst and karstified limestone, was 0.0041 m/s to 0.006 m/s.

In addition to the qualitative analysis mentioned above, a quantitative analysis of the tracing test was also performed (Milanović P, 1979), on the basis of which it was concluded that about 4% of the dye tracer flew out during the tracer test. The reason for such a small yield of dye tracer can be found in the partial adsorption of the tracer on soil particles (*terra rosa* or clay minerals) that exist in the epikarst and that are suspended in water (Milanović P, 1981) and of course due to branching of the network of channels, which have a siphonal character in certain parts, so when the tracer gets into that channel, it cannot continue moving until there is an infiltration of a larger amount of water from the surface and an increase in pressure. However, amount of percolating groundwater, as it was mentioned, has been reducing during the monitoring of tracer test in Peč cave. On the other hand, there are a lot of fissures and channels that led groundwater away from cave.

In the third group of locations: A, B, G, M, in which the least water was collected in containers, and therefore

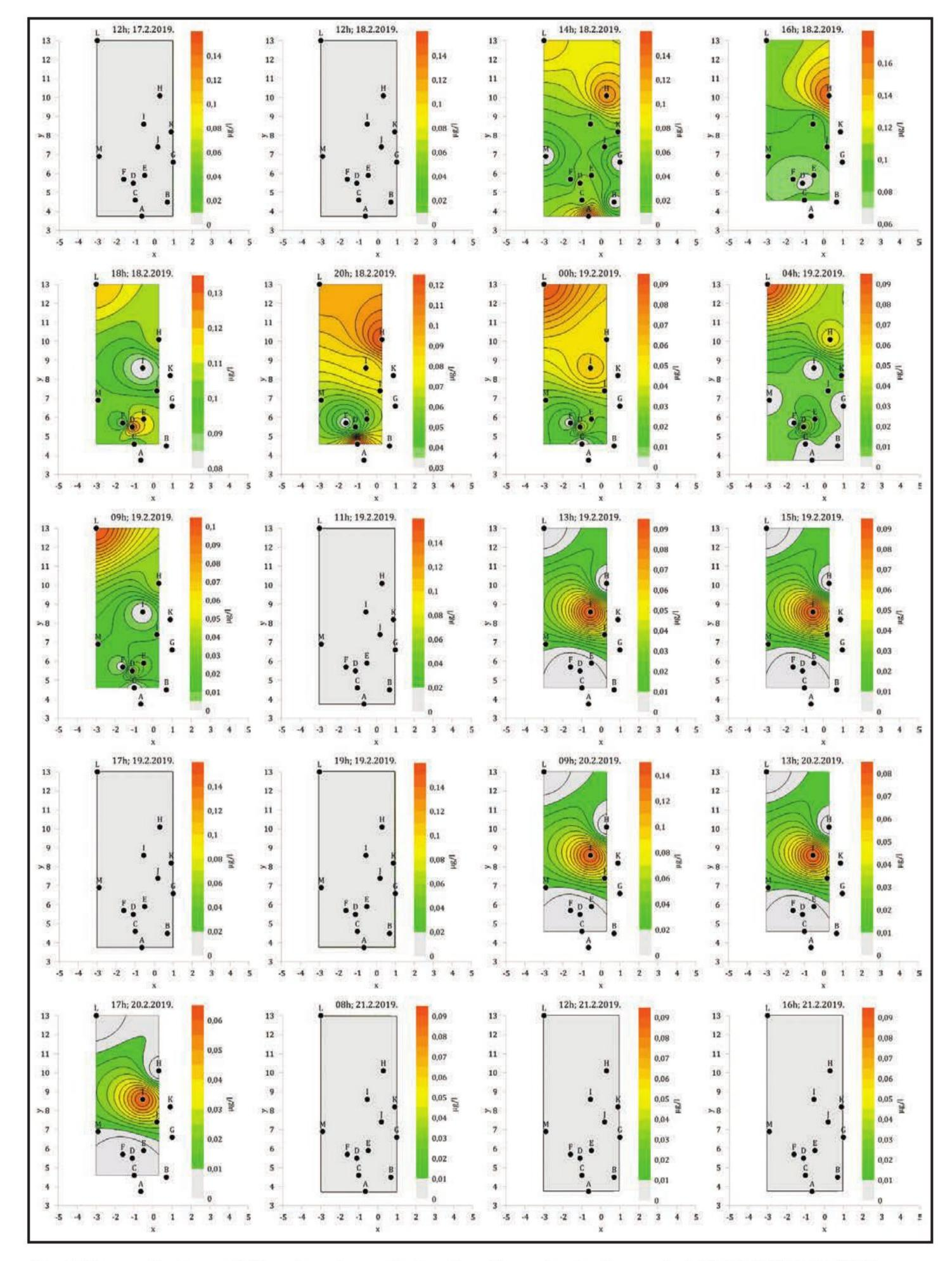


Fig. 5 Concentrations of Uranine at monitoring locations, during tracer test 18.2.2019-21.2.2019

types of groundwater flow occurring in the unsaturated (epikarst) zone (Fig. 6): 1) large fracture – drains; 2) medium fracture; 3) small fissures. Furthermore, the result of the dye tracing experiment at Peč cave, showed that the epikarst behaves like a semipermeable membrane, which retains some water and substance, but then releases it in the next "moment". "The moment of detachment" can be immediately after arrival of the next wave of infiltrated water that is to say few hours or few days later. The distance that the groundwater crossing from LTP to the point of percolation on the ceiling of the cave, affects the time that the water spends underground, but the permeability and size of the cavities (Fig. 6, channels (1) and (2)) through which groundwater circulates are the primary factor in this case. Finally, it should be noted that there are probably channels through which the ground-

Maps that show the change in concentration of dye tracer over time and within the space of the Pecs cave at locations A to M (Fig. 5) were made. The coordinates of the locations are shown in the local reference system in relation to the entrance to the Peč cave. Coordinates (0, 0) were assigned to entrance location for these purposes. Maps are shown for all sampling time sections until February 21, 2019 at 6 PM, the end of the monitoring.

Conclusions

The breakthrough curves of the dye tracer showed existence of three types of fissures/fractures differing in their hydrogeological function resulting mainly from fissures and channels width, and it is based on the different

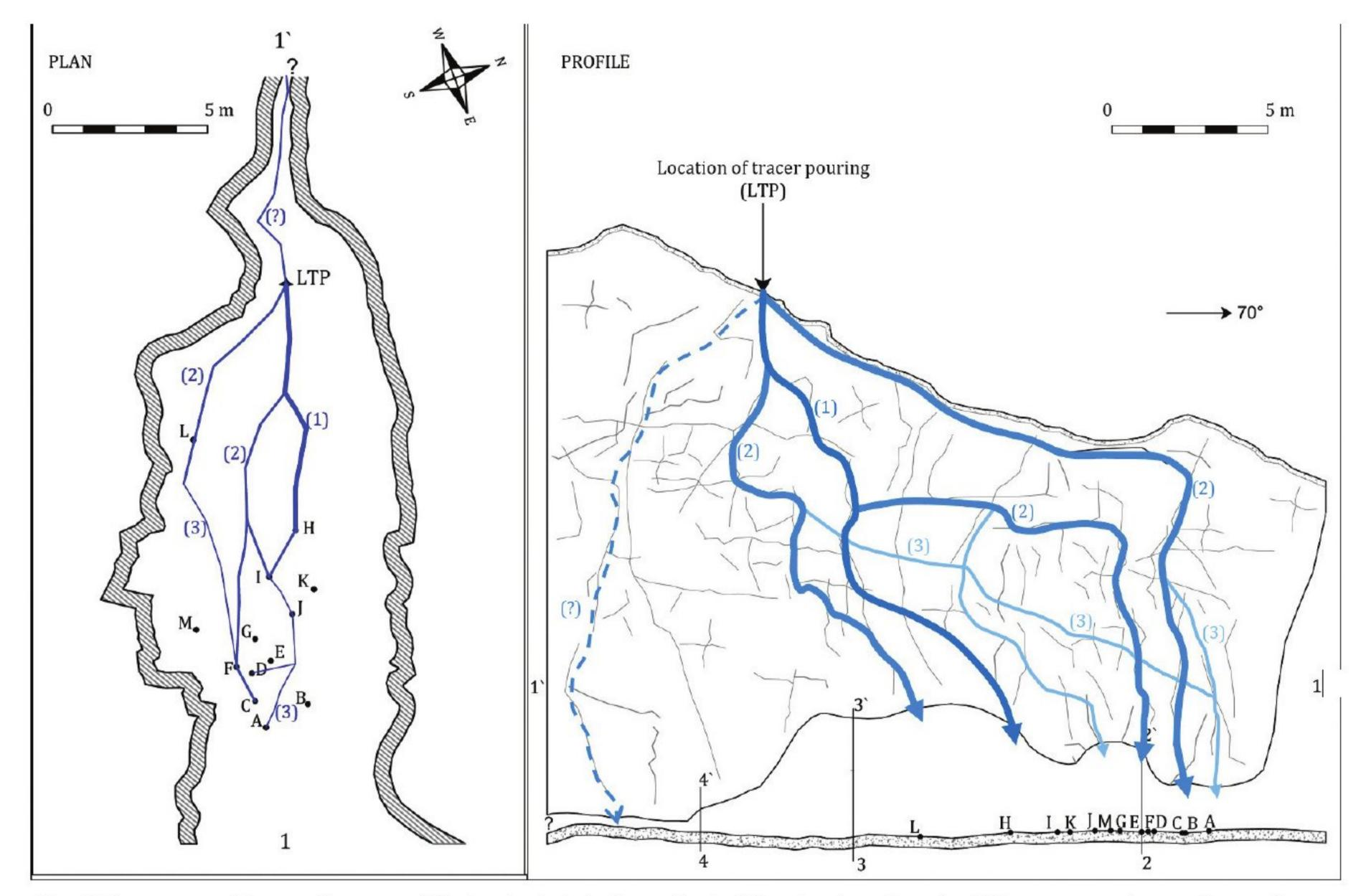


Fig. 5 Three types of fissures/fractures differing in their hydrogeological function based on the different types of groundwater flow

137

water flows towards the deeper parts of the cave (fissures/ channels marked with (?), in Fig. 6), whose appearance in the form of drip water could not be tracked and measured due to the small dimensions of the channel that exists on at the end of the Peč cave.

References

- Marinović V, Petrović B, 2021: Stochastic simulation and prediction of turbidity dy-namics in karst systems. Case study: Mokra karst spring (SE Serbia), Review of the Bulgarian Geological Society, 82: 222–224
- 6. Petrović B, 2020b: The functioning and impact of epikarst oh the regime, balance and groundwater quality of the eastern part of the Suva planina mountain karst system, (in Serbian). PhD Thesis, University of Belgrade, Faculty of Mining and Geology, Serbia, 305 p
- 7. Stevanović Z, 1994: Karst groundwaters of Carpatho-Balkanides in Eastern Serbia, In: Stevanović Z, Filipović B (eds) Groundwaters in Carbonate Rocks of the Carpatho-Balkan Mountain Range. CBGA, Belgrade, Serbia, pp. 203-237
- Stevanović Z, 1995: Karst groundwater of Serbia
 use and potentiality for regional water supply (In Serbian). In: Stevanović Z. (ed.), Lithospheric water
- Milanović P., 1979: Hidrogeologija karsta i metode istraživanja, Hidroelektrane na Trebišnjici, Institut za korištenje i zaštitu voda na kršu, Trebinje, p. 302
- Milanović P., 1981: Karst hydrogeology, Water Resources Publications, Littleton
- Petrović B, Marinović V, 2022: Quantitative and Geochemical Characterization of the Mokra Karst Aquifer (SE Serbia) by Time Series Analysis and Stochastic Modelling, Eurokarst 2022 - Topic 2 5B - Methods to Study Karst Aquifers, Malaga, Spain
- Petrović B, 2020a: Intrinsic groundwater vulnerability assessment by multiparameter methods, a case study of Suva Planina Mountain (SE Serbia). Environ Earth Sci 79: 85

mineral resources of Serbia. University of Belgrade, Faculty of Mining and Geology, Belgrade, Serbia, pp 77-116

Patronages and Committees	»	5
Participants	»	7
Presentation Rosario Ruggieri, President of CIRS Ragusa	»	9
Programme	»	11

Index _____

SCIENTIFIC CONTRIBUTIONS

- Mario Parise, Umberto Samuele D'Ettorre and Isabella Serena Liso		
Degradation of the Karst Environment	»	35

- Isabella Serena Liso, Luca Pisano and Francesca Lagna Distribution, Typology and Hydraulic Function of Dolines in Salento Peninsula (Southern Italy) » 41

- Rosario Ruggieri, Antonio Bambina, Antonello Ingallinera, Gianbattista Mazzara, Abdelsalam Elshaafi, Awad Bilal, Fathi Salloum, Saad El-Shari Karst of Cyrenaica: 2022 Second Phase of Research on Al Jabal Al Akhdar, North-East Libya » 63

- Philippe Fleury

- Roberto Grammatico, Luigi Fontana, Rosario Bonventre		
Karst system Malafollia - La Stretta (Castelvetrano, south-western Sicily):		
underground traces of the 1968 Belice's earthquake	»	91
- Zoran Stevanović, Aleksandra Maran Stevanović		
Springs and Caves Treasury at the Edge of Mesopotamia	»	97
- Mirela Metushaj		
The importance of marine caves and coastal areas in Albania		
and the impact regarding national and international security	>>	103

- Leskovar, Karlo, Loborec, Jelena, Biondi, Ranko, Meaški, Hrvoje, Land cover and land use analysis during climate change for coastal karst catchment area in Zadar County, Croatia
- Saad K. Elebaidi, Abdelkarem A. S. Elgazali, Ahmed M. Muftah and Mohamed S.E. El Faitouri
A New Contribution to the Facial Model of the Eocene Darnah Formation and its Impact
on the Karstic Daboussiah Spring at Al Jabal al Akhdar in NE Libya
-Ermira Jashiku Geoinformation of Protected Karst Springs in Southern Mountainous Region of Albania » 121
- Metka Petrič, Nataša Ravbar, Blaž Kogovšek, Marina Gacin, Peter Frantar
Examples of Good Practices of Cooperation Between Administrative Bodies
and Research Institutions in the Process of Protecting Karst Water Resources
- Branislav Petrović
The Flow Conditions in the Epikarst Zone of a Karst Aquifer.
Case Study: Suva planina Mt., East Serbia

- Samvel M. Shahinyan, Aram Dayan, Ani Badasyan The Man, Nature and Artificial Sacral Cavities	»>	163
- Samvel M. Shahinyan, Armen Datyan, Boris Gaspayan Primaeval civilizational culture and the architecture of rock cut sanctuaries (artificial cavities)	»	169
- Alessio Fabbricatore Isonzo front: the caves of Karst plateau	»	173

- Zoltán Imecs, András Máthé, Balázs Nagy, László Mari, Balázs Kohán, Tamás Telbisz

- Tamás Telbisz, László Mari, Margit Kőszegi, Zsolt Bottlik, Tibor Standovár, Péter Gruber,
Petra Radeljak-Kaufmann, Ivan Šulc, Neven Bočić, Alena Gessert, Janetta Nestorová-Dická,
Jelena Ćalić, Jelena Kovačević-Majkić, Jovana Brankov, Jasna Micić, Zoltán Imecs,
András Máthé, Christos Stergiou
Park-Local People-Tourist Relationships in Karst National Parks,
the presentation of an International Project
- Merita Dollma
Protected karst coastal areas of the Albanian Riviera
- Fatlinda Shkurti, Albina Sinani
Karstic Ecosystems of Vlora Region and their Management
- Albina Sinani, Fatlinda Shkurti
Protection of Karst Areas in Gjirokastra Region » 205

V $n_{1} \sqrt{2} I n_{1} \sqrt{2} n_{1} \sqrt{2} n_{1} \sqrt{2} I n_{1} \sqrt{2} n_{1}$


- Ivan Šulc, Tamás Telbisz, László Mari, Petra Radeljak Kaufmann
Visitor Perception of Landscape Values in Karst National Parks
The Case of Krka Np, Croatia
- Ermiona Braholli
Karst and ecosistem service in the large Limestones Massif (T3-J1)
of Mali i Thatë-Rakicka, Southeastern Albania
- Grassi S., Morreale G., Latino F., Sturiale G. and Imposa S.
Geophysical Surveys for the Identification of Caves: the Case Study
of "Micio Conti Lava Tube" San Gregorio di Catania (Sicily)

- Moftah H. El Shawaihdi
Importance of Darnah Formation for Karstification in Al Jabal Al Akhdar,
Northeast Libya: its Diagenetic Process and Burial History » 231
- Esam O. Abdulsamad i and Mansour M. Elbabour i Braknoot Karst Lakes, Cyrenaica, NE Libya: A Geological Overview
- Vincenza Messana, Giulia Casamento The Grand tour of the evaporitic karst areas of western Sicily:
a geotourist itinerary of knowledge and enhancement

- Branko Jalžić, Natalija Sudar, Ante Gracin, Zoran Demaria
Cave mines of the Vis Island
- Saad M. El-Shari
Karst Cavities Investigation in Sidi Al-Hemri Area, Using Geoelectric-Resistivity Survey » 251
- Abdelsalam Elshaafi, Awad Bilal, Fathi Salloum, Rosario Ruggieri, Muftah H. El Shawaihdi
Hawa Fteah Collapsed Doline-Cave in Al-Jabal Al-Akhdar Area, ne Libya:
one of the Oldest Caves in North Africa and the Mediterranean Basin
one of the Oldest Caves in North Annea and the Mediterranean Dash
- Martin Knez, Tadej Slabe, Franci Gabrovšek, Metka Petrič, Hong Liu
Karstology as Branch of Science
- Ahmed M. Muftah and Mohammed F. El Hassi
Highlights on Some Important Geosites in Al Jabal al Akhdar,
Northeastern Libya: a Protection Alert
- Pappalardo G., Mineo S.
Physical-mechanical characterization of carbonate rocks used for the

SPONSOR





VILLA ZINA PARK HOTEL

www.villazina.it

info@villazina.it

TEL. 0923.973937

ACCIND. Abruzzo controlli non distruttivi







CON-CRETAMENTE CERAMICHE



cell. 338 6328195 · iolandagalletti@gmail.com





REGIONE SICILIANA Assessorato dei Beni Culturali e dell'Identità Siciliana Dipartimento dei Beni Culturali e dell'Identità Siciliana



UNIVERSITÀ DI CATANIA



UNIVERSITY OF BENGHAZI



UNIVERSITÀ DEGLI STUDI DI MESSINA - MIFT



UNIVERSITÀ degli studi di bari ALDO MORO



Dipartimento di Scienze della Terra e del Mare UNIVERSITÀ DI PALERMO











ISPRA Istituto Superiore per la Protezione e la Ricerca Ambientale

eistema Nazionale per la Protezione dell'Ambiente



ARS

ASSEMBLEA REGIONALE

SICILIANA

Ordine Regionale Geologi Sicilia

















Fédération Française de Spéléologie